# LONG BEACH, CALIFORNIA

# City Community Data Profile

Vantage Point 2015: 12th District Community Indicators Project

Federal Reserve Bank of San Francisco

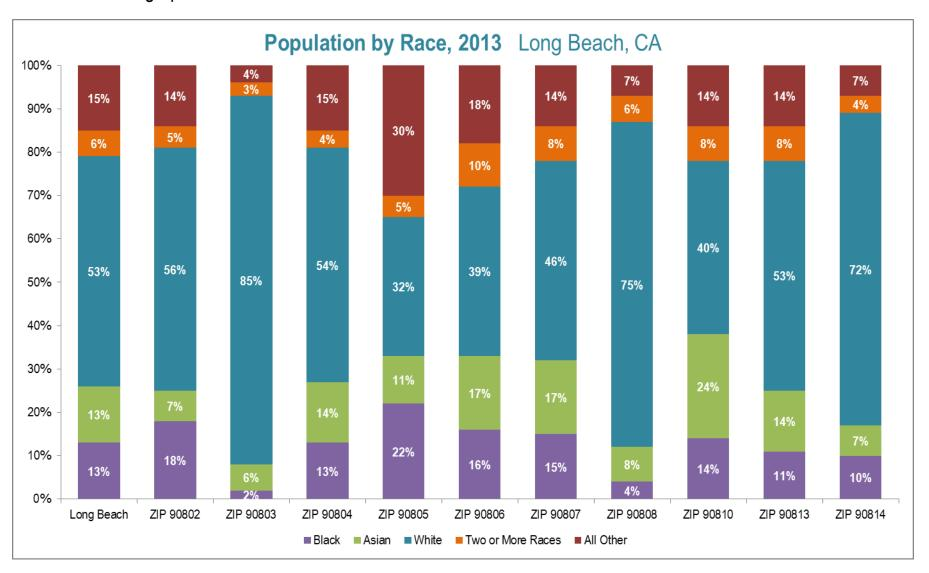
Project Contact: Gabriella Chiarenza

gabriella.chiarenza@sf.frb.org

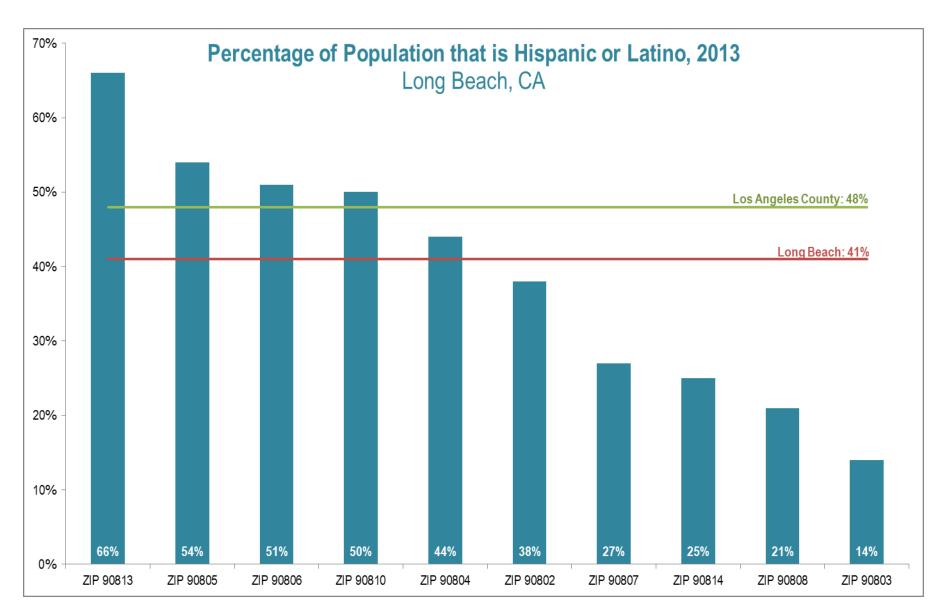
Includes data for ZIP codes 90802, 90803, 90804, 90805, 90806, 90807, 90808, 90810, 90813, and 90814, with comparative data for the city of Long Beach and Los Angeles County



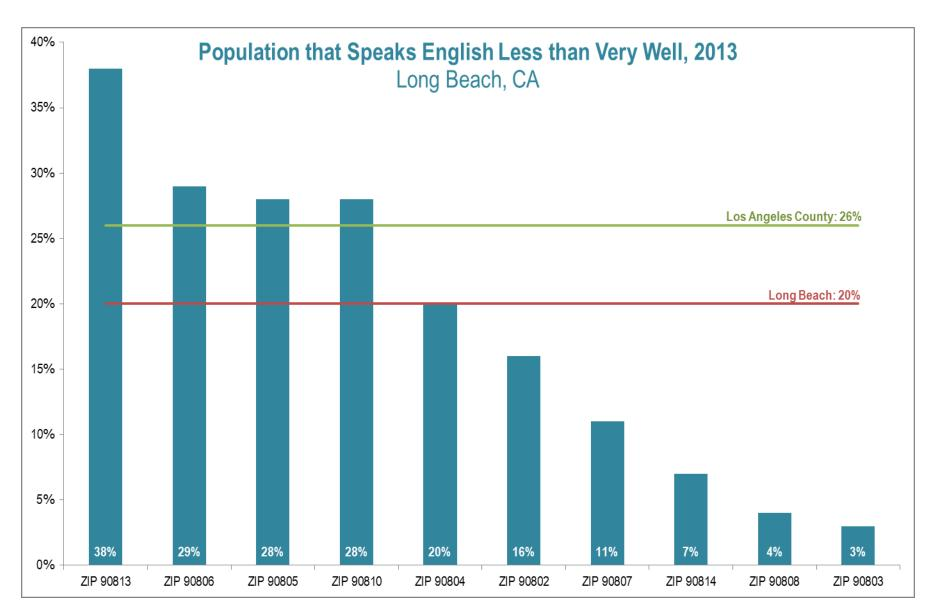
#### Social and Demographic Data



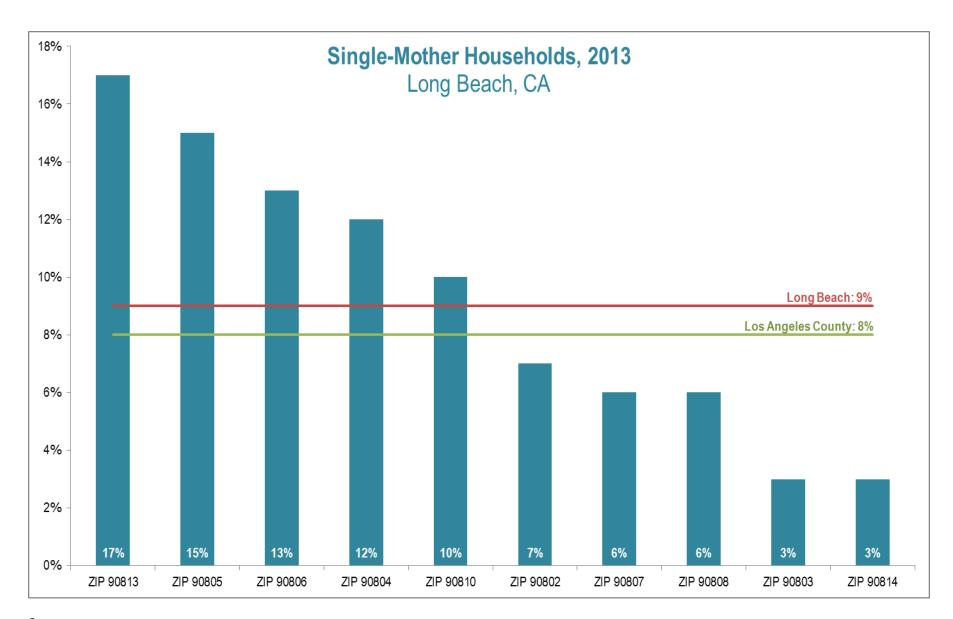
Source: ACS 09-13, B02001, of total population



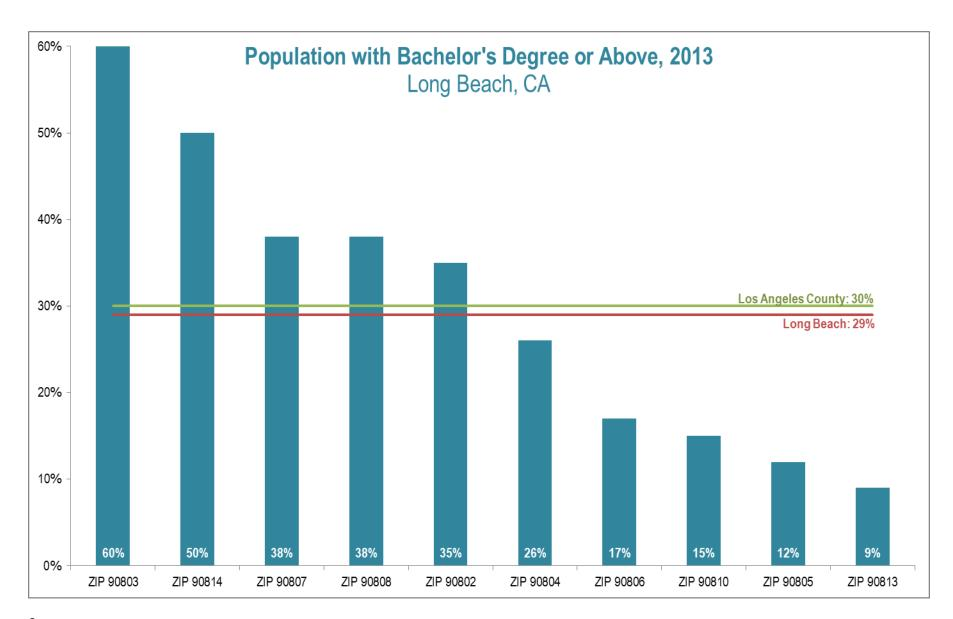
Source: ACS 09-13, B03003, of total population



Source: ACS 09-13, DP02, of population 5 yrs and older

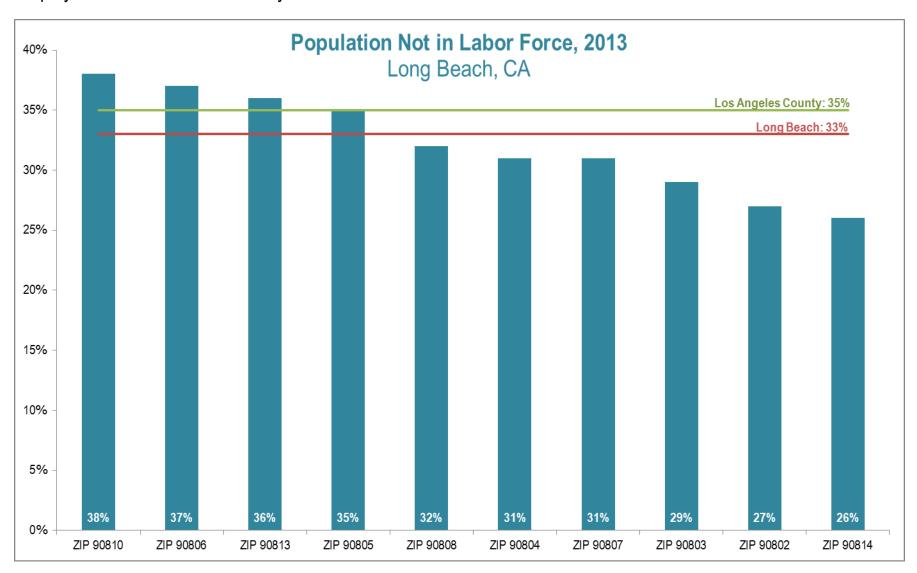


Source: ACS 09-13, DP02, of total family households

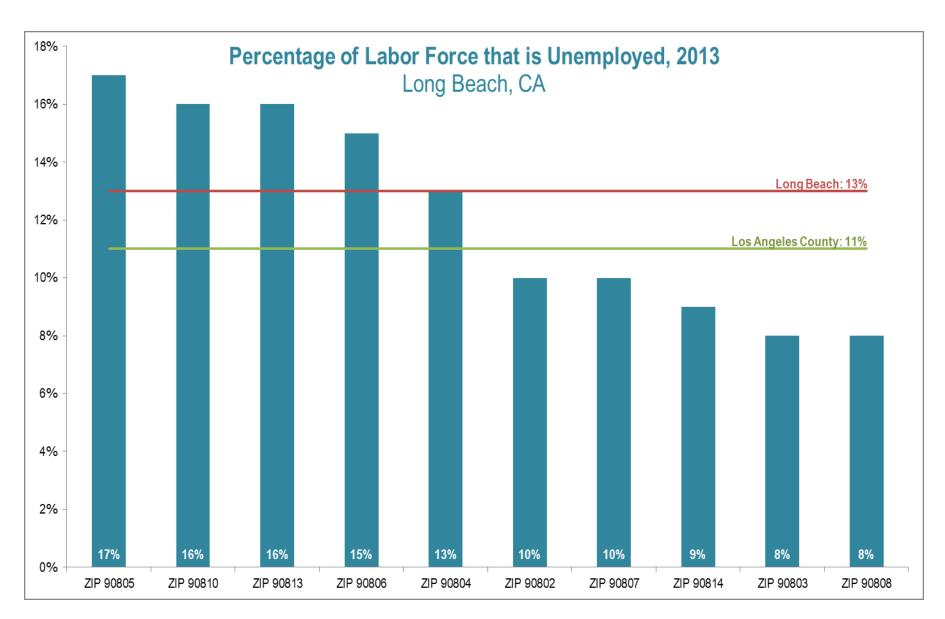


Source: ACS 09-13, DP02, of population 25 yrs and older

## **Employment and Financial Stability Data**



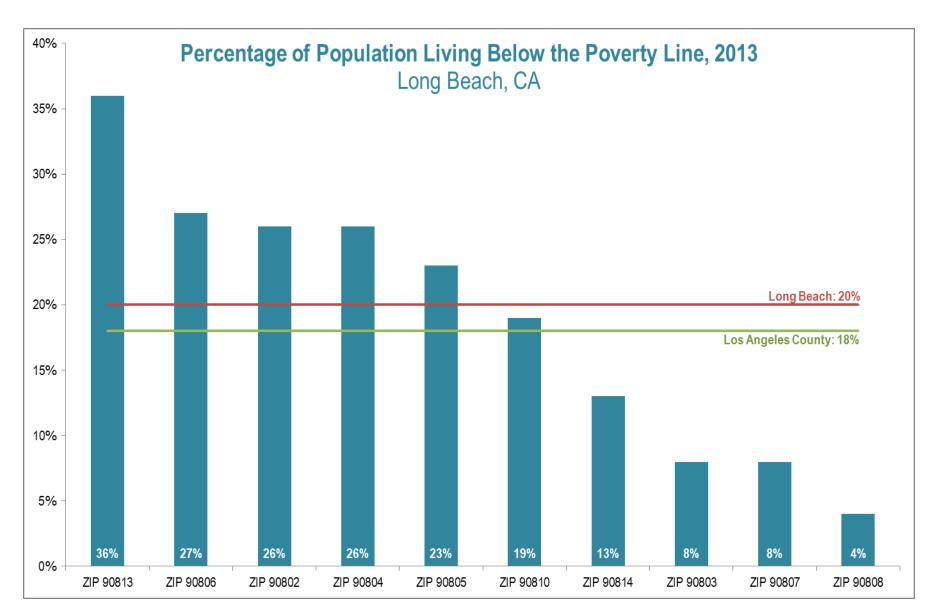
Source: ACS 09-13, DP03, of population 16 years and older



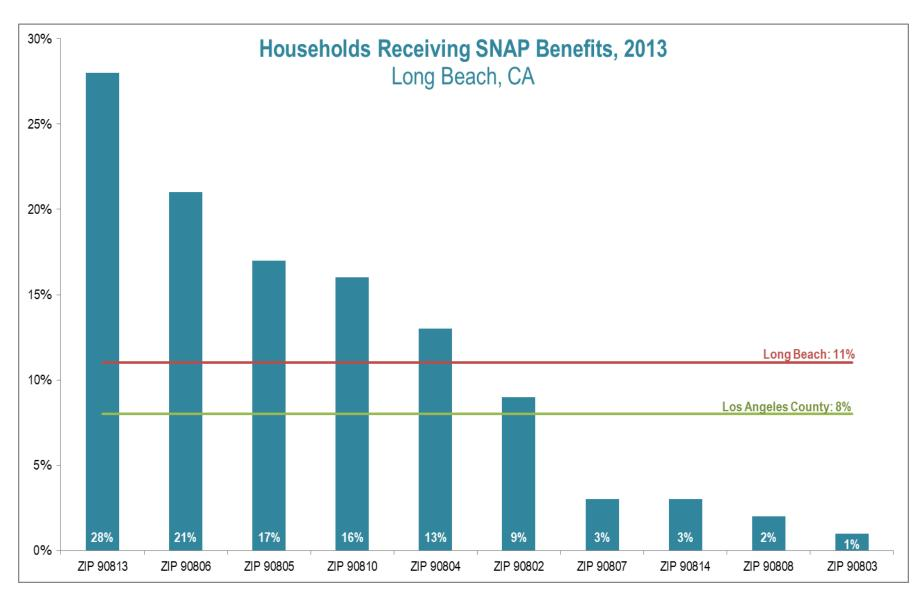
Source: ACS 09-13, DP03, of civilian labor force



Source: ACS 09-13, DP03, of total households

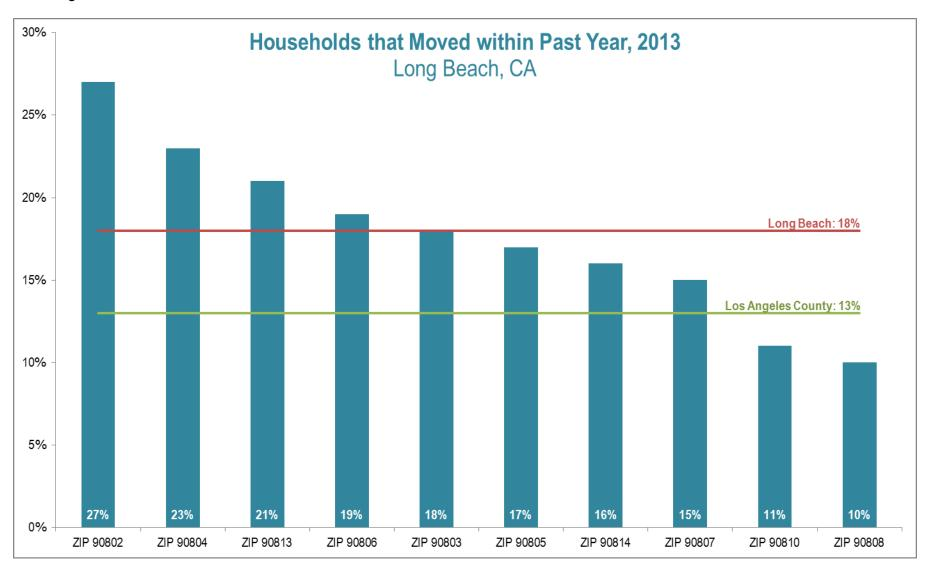


Source: ACS 09-13, DP03, of total population

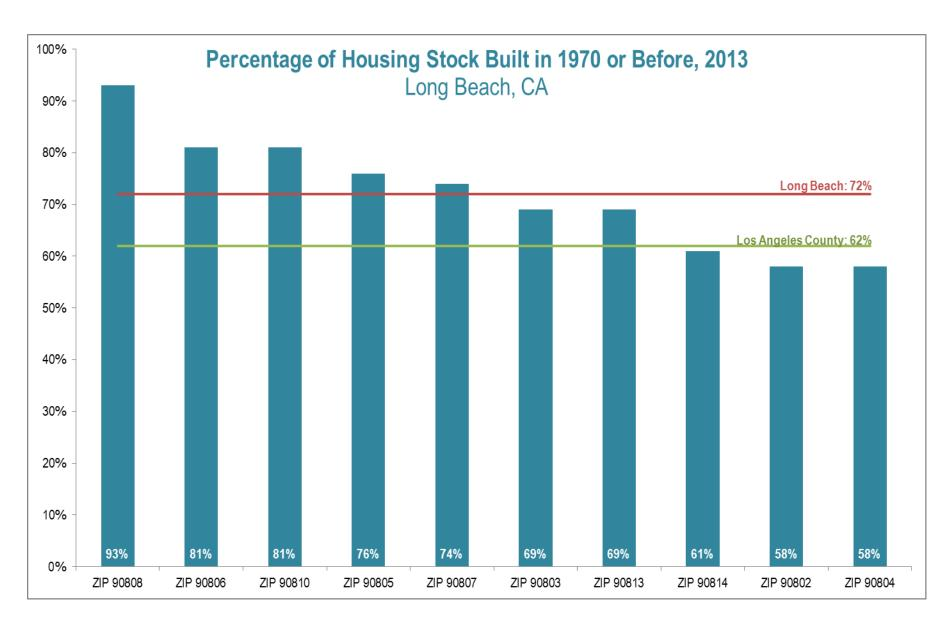


Source: ACS 09-13, DP03, of total households (Note: SNAP is the Supplemental Nutrition Assistance Program, also known as food stamps)

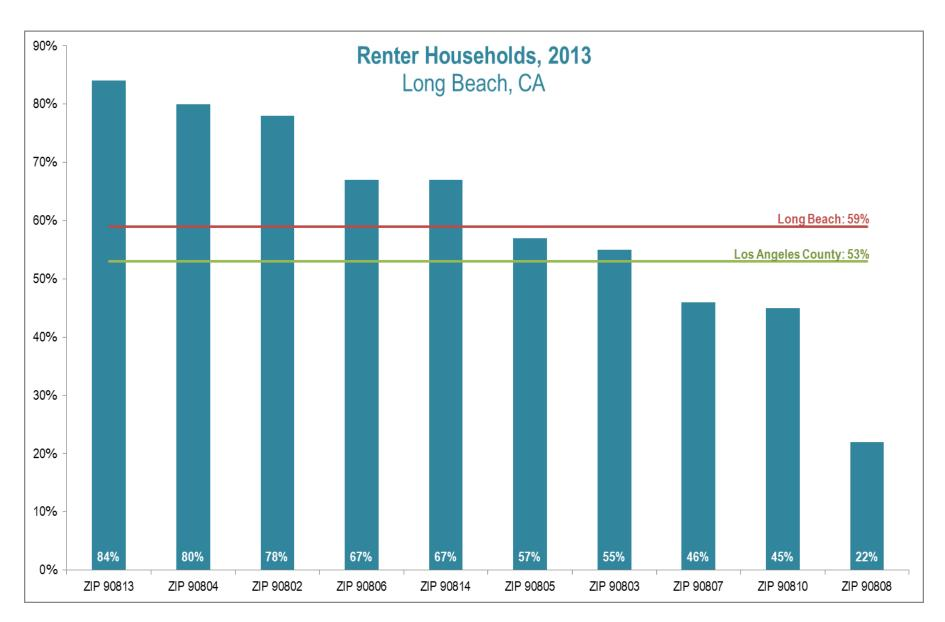
## **Housing Data**



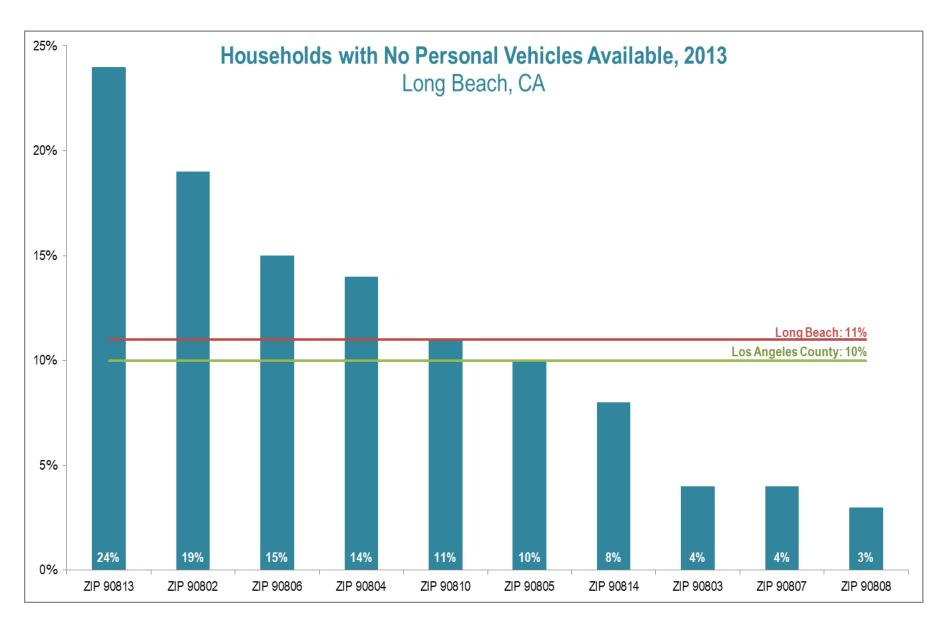
Source: ACS 09-13, DP02, of population 1 year and older



Source: ACS 09-13, DP04, of total housing units



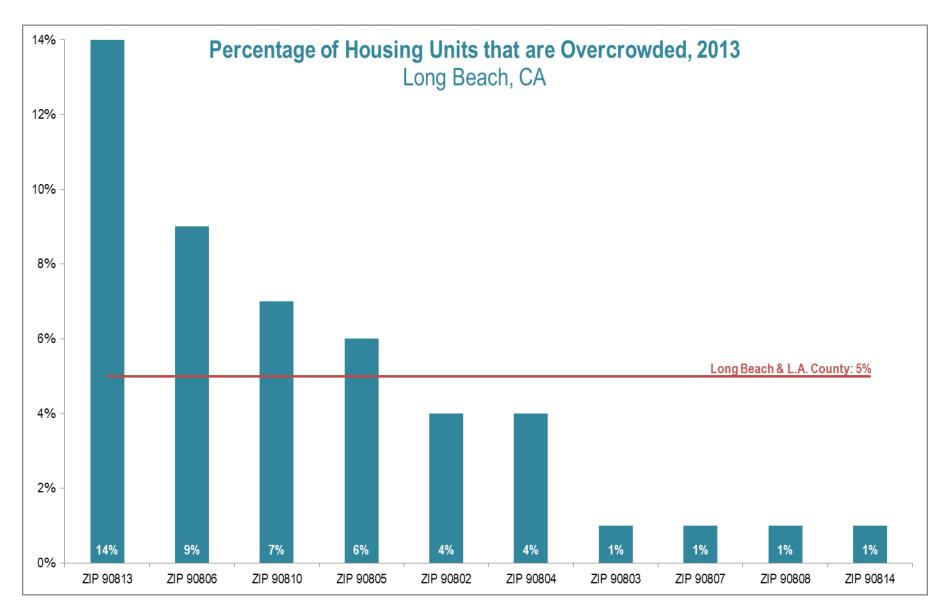
Source: ACS 09-13, DP04, of occupied housing units



Source: ACS 09-13, DP04, of occupied housing units



Source: ACS 09-13, DP04, of renter-occupied households (Note: A household is considered to have a housing cost burden if it is paying 30 percent or more of its income on housing costs, including rent, utilities, mortgage payments, and insurance)



Source: ACS 09-13, DP04, of occupied housing units (Note: Overcrowded housing units are defined as those with 1.5 or more occupants per room)